# City of Scottsbluff, Nebraska

Monday, April 17, 2017 Regular Meeting

## **Item Reports1**

Council to receive a status report on the progress of the East Overland Corridor Development.

**Staff Contact: Annie Folck, City Planner** 

## Agenda Statement

Item No.

For meeting of: April 17, 2017

AGENDA TITLE: East Overland Revitalization Update

SUBMITTED BY DEPARTMENT/ORGANIZATION: Development Services Department

**PRESENTATION BY:** 

**SUMMARY EXPLANATION:** The City of Scottsbluff has received a \$30,000 planning grant for the southeast neighborhood of Scottsbluff. Once the plan is completed, the City can apply for up to \$700,000 of implementation funds for qualifying activities identified in the plan. StudioInsite has been contracted to develop a Revitalization Plan that would identify activities that would qualify for the implementation grant. They did their first round of public meetings on March 20 and 21 and are back again for another round of public input. Another Open House will be held at Roosevelt Elementary on April 18<sup>th</sup> from 5:30-7:00.

# BOARD/COMMISSION RECOMMENDATION: STAFF RECOMMENDATION: EXHIBITS Resolution □ Ordinance □ Contract □ Minutes Plan/Map Other (specify) □ NOTIFICATION LIST: Yes □ No □ Further Instructions □ APPROVAL FOR SUBMITTAL: City Manager

Rev 3/1/99CClerk

















Stakeholder Meetings and Team Worksession















Public Open House at Roosevelt Elementary School







Charrette #1 March 20-22, 2017 / City Council Summary

### East Overland Corridor Revitalization Plan Key Stakeholder Ideas

- Community Connections
   "Welcome" to East Overland
   Connect Broadway to Downtown
   Re-introduce to Scottbluff community
- Pedestrian Safety Improvements Roosevelt Elementary crossing Pedestrian and bicyclist safety
- Small Business Opportunities Support local businesses Encourage additional small business
- History and Culture of the East Overland Multi-generation families and businesses Sugar beet industry Latino, Lakota, and German Russians

#### East Overland Corridor Revitalization Plan

#### This is what we've heard from you -

#### Community Assets -

Veterans Park Neighbor Park Rincon Latino La Bamba

Roosevelt School

Platte Valley Creamery

Community oriented businesses
Good visibility for businesses

Truck route access

Veterans' Day Parade

Annual Dinner

Welcoming community

Easy access from highway Diverse businesses and cultures

Walking distance to local businesses

#### East Overland Corridor Revitalization Plan

#### This is what we've heard from you -

#### Community Needs -

Fresh produce/grocery options
Outdoor activity space
Consistent property maintenance
Investment and interest from greater Scottsbluff
Business loans/grants for building renovations
Parking for businesses
Additional street lights
Improved connection to Broadway
Code enforcement
Additional businesses and tenants
Slower traffic to improve safety
Additional support from the city
Improved stormwater management and drainage
Public art features and opportunities
Improved/maintained business signage

#### East Overland Corridor Revitalization Plan

#### This is what we've heard from you -

#### Suggested Businesses/Destinations -

Outdoor activity center for parades Small business resource center Satellite technology/education cente Fresh produce market CAPWN Clinic

Family-oriented destinations and activities

## East Overland Corridor Revitalization Plan What do you think?







## East Overland Corridor Revitalization Plan What do you think?





## East Overland Corridor Revitalization Plan What do you think?



Additional trees

graditional coupped formation to what also life do for Brandway & Be more to see almost sout asked on yellowing

## East Overland Corridor Revitalization Plan What do you think?



Cagun Clease cont for those without transportation

77

#### What We Heard from Stakeholder Interviews





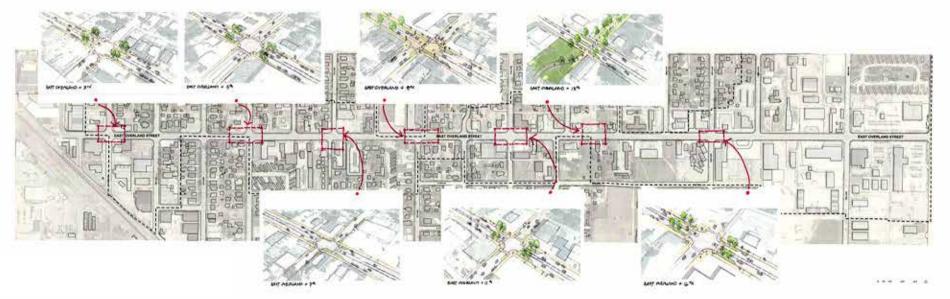


Charrette #1 March 20-22, 2017 / City Council Summary



East Overfland Corridor Character Districts Diagram





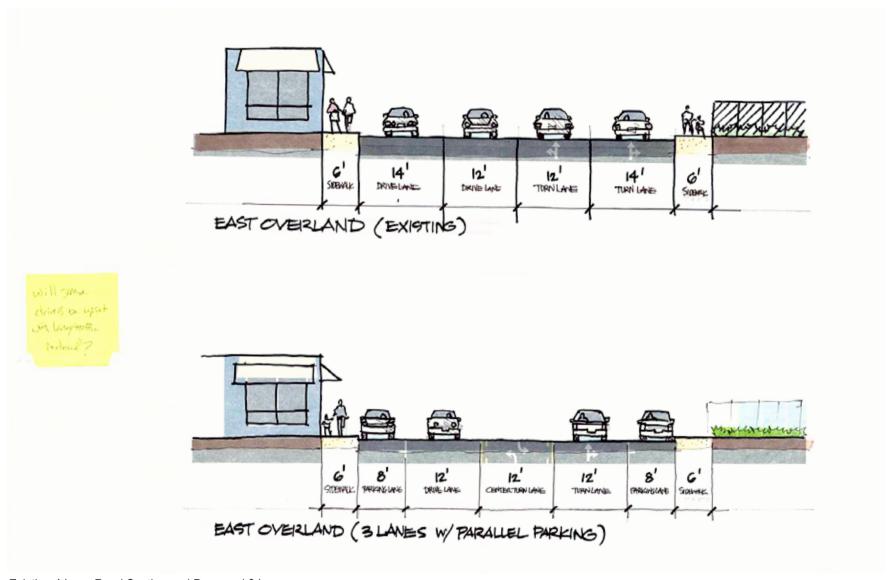
East Overfland Corridor Key Intersection Diagrams







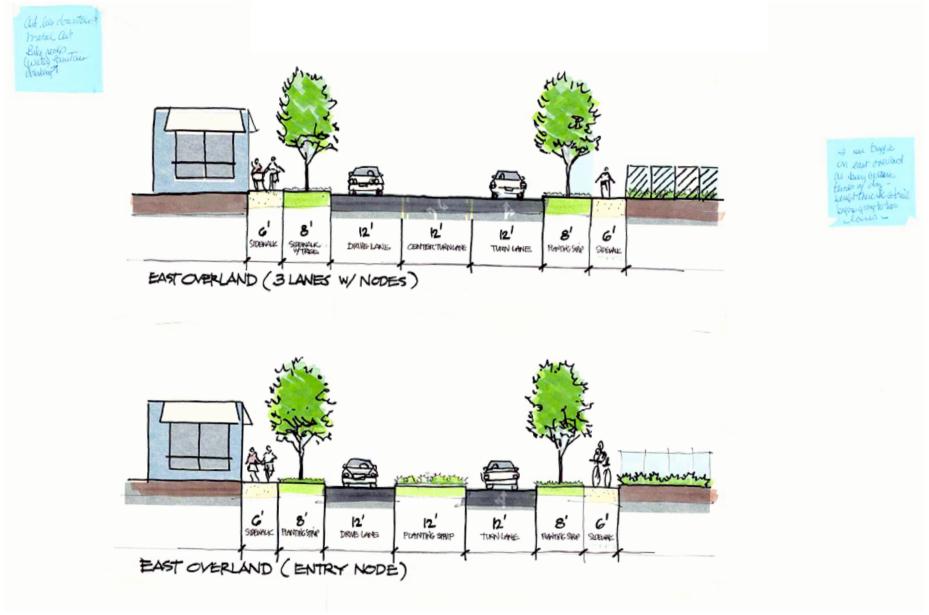
Charrette #1 March 20-22, 2017 / City Council Summary



Existing 4 Lane Road Section and Proposed 3 Lane Road Section with Parallel Parking



Charrette #1 March 20-22, 2017 / City Council Summary



Proposed Road Sections with Landscaped Nodes











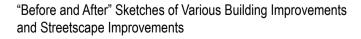










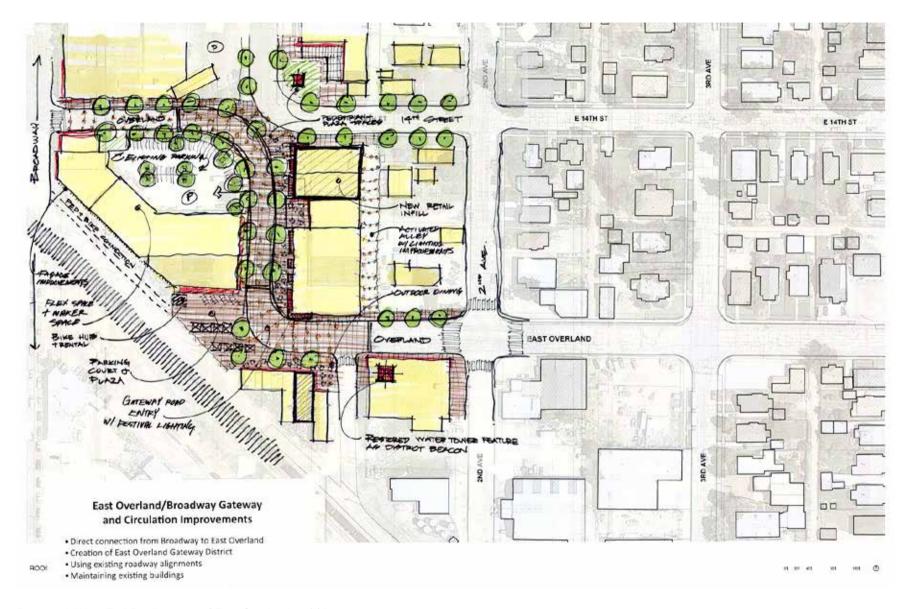








Charrette #1 March 20-22, 2017 / City Council Summary



Proposed West End Realignment of East Overland at 14th and Broadway (Alternative #1)







Charrette #1 March 20-22, 2017 / City Council Summary



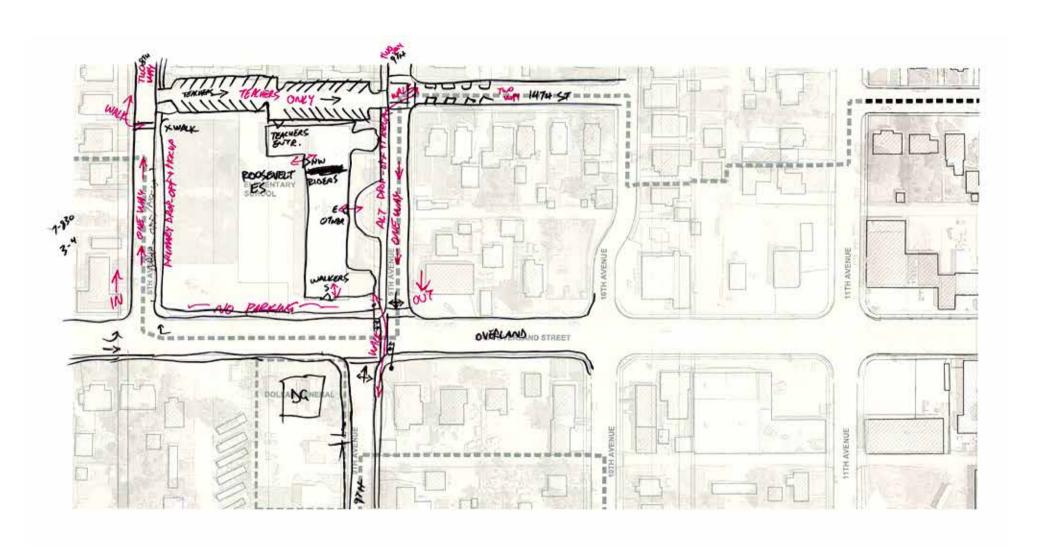
Proposed West End Realignment of East Overland at 14th and Broadway (Alternative #2)







Charrette #1 March 20-22, 2017 / City Council Summary




Proposed Auto Circulation Patterns for Roosevelt Elementary School







Charrette #1 March 20-22, 2017 / City Council Summary



Proposed Streetscape Signage and Landscape Elements


























Precedent Images from Other Streetscape and Placemaking Projects





